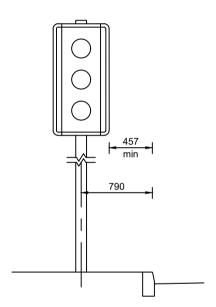
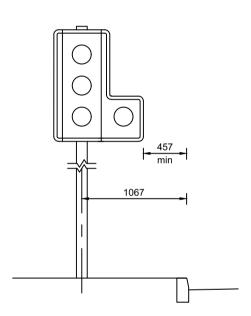
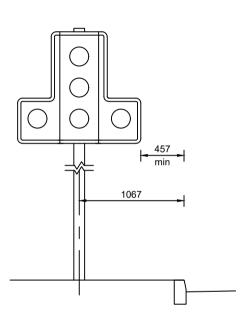
All dimensions are in millimetres unless otherwise stated.











©Crown copyright 2015. All rights reserved. Use of this image is limited to viewing on-line and printing one copy. Leicestershire County Council. 100019271



TITLE:

ENVIRONMENT AND
TRANSPORT DEPARTMENT

TRAFFIC SIGNS

| TRAFFIC SIGNAL POLE POSITION IN RELATION TO KERB  |
|---|
| THE REPORT OF THE PROPERTY OF |

| DRAWING NUMBER                                    | DATE       | Υ       |            |   |
|---|------------|---------|------------|---|
| SD/1200/51  | APRIL 2024 |         |            |   |
| AUTOCAD REF SCALE                                 |            | <b></b> |            |   |
|   |            | n       | 01.04.2024 | Supersedes Dwg. SD/12/51 - September 2002 |
| K:\GENERAL\D9997STDDRG\STD DRGS 2015 NOT TO SCALE |            | Rev     | Date       | Notes on Revision                         |